Appendix I

Historic Built Environment Reconnaissance Survey

EIS for Proposed Modernization and Expansion of TBR			
This page left blank intentionally.			

Reconnaissance Survey – Historic Built Environment

Portions of the Proposed Townsend Bombing Range Expansion Area McIntosh and Long Counties, Georgia



Michelle Michael, MHP, Architectural Historian NAVFAC Southeast February 21, 2012



Executive Summary

The National Historic Preservation Act of 1966 (NHPA) requires Federal agencies to consider cultural resources under their stewardship. This includes the identification, documentation, and evaluation of properties for eligibility and listing in the National Register of Historic Places. Further, Section 106 of the National Historic Preservation Act of 1966 (NHPA) as codified in 36 CFR 800 requires Federal Agencies to consider cultural resources when planning Federal undertakings. The Department of Defense (DoD) has issued Department of Defense Instruction 4715.16, which establishes and assigns DoD responsibility for the integrated management of cultural resources on DoD-managed lands. The U.S. Marine Corps (USMC) has also issued instruction on the management of Cultural Resources on USMC-managed lands in Operations Instruction 5090.2A, change 2 which has been issued to ensure agency compliance with Section 106 of the NHPA and other cultural resources laws and regulations.

In addition to the NHPA, Federal agencies are also responsible for compliance with the National Environmental Policy Act (NEPA). NEPA requires Federal agencies to examine the potential impacts of their proposed actions on the human environment. In compliance with NEPA an Environmental Impact Statement (EIS) has been prepared to evaluate the potential environmental impacts of acquiring additional property and constructing the necessary infrastructure to support the mission at Townsend Bombing Range (TBR), Georgia. An EIS is a detailed public document that complies with the requirements of NEPA by assessing the potential impacts that a major federal action may have on the human environment. Potential impacts from four action alternatives and the No Action Alternative are under analysis. This analysis includes potential impacts to the following environmental areas: land use; socioeconomics; recreation; wetlands; water resources; operations and airspace; noise; biological resources; cultural resources; air quality; transportation; topography, geology, and soils; utilities and infrastructure; and, hazardous materials and waste.

A reconnaissance survey was conducted, in accordance with the NHPA, to identify and document cultural resources; specifically historic built resources within the proposed expansion areas. The NHPA requires that Federal agencies take into account historic properties that may be impacted by Federal projects or undertakings. Under the NHPA a historic property is one that has been determined eligible for listing in the National Register of Historic Places (NRHP). As defined by the National Register, historic built resources include buildings, structures, objects, and districts. The reconnaissance survey documented all of the historic built resources within the proposed expansion boundaries. This survey report is the result of that reconnaissance survey. The following statements summarize the findings of the reconnaissance survey.

- No historic built resources within the proposed expansion areas have previously been determined eligible for listing in the NRHP.
- The historic built resources reconnaissance survey identified five (5) properties within the proposed expansion area that will require evaluation for listing in the National Register of Historic Places should the USMC move forward to acquire the parcels within which these properties lie. These properties are the Rozier Cemetery, The Georgia Coast & Piedmont Railroad Bed, House at 64 Low Country Lane, the Snuff Box Canal, and the Old Barrington Road.
- All the properties recorded are noted for future evaluation if the boundaries or mission changes.

	Table of Contents	
	Executive Summary	2
I.	Description of the Undertaking	4
II.	Area of Potential Effects (APE)	4
III.		6
IV.	Survey Results	11
V.	Conclusion and Recommendations	27
VI.	Professional Qualifications	29
VII		29
Ap	pendix A: Existing Survey Site Forms	30
-		
	<u>List of Figures</u>	
1.	USGS Map with Aerial illustrating the proposed expansion areas for Tow	nsend
	Bombing Range, SEARCH, Inc.	5
2.	The Walthourville Presbyterian Church.	6
3.	The Woodmanston Plantation Site.	6
4.	Map of National Register listed properties near proposed expansion area.	7
5.	Proposed Expansion Area for Townsend Bombing Range with Potential C	ultural
	Resources Identified by SEARCH, INC.	10
6.	Map of the proposed expansion area with location information for built	
	environment resources.	15
7.	Marker for B.B. Rozier	17
8.	View of Rozier Cemetery and fence	17
9.	View of 825 Butter Davis Road	18
10.	House on west side of Butter Davis Road	19
11.	View of the Poppell House	19
	Photo of the Cleary Davis House in the distance.	20
13.	This map from Official Guide of the Railways, April 1918	20
14.	The Lennie Mae Middleton House.	21
15.	Middleton Memorial Methodist Church	21
16.	Middleton Memorial Church Cemetery	21
17.	House at 64 Low Country Lane on the south side of Hwy 57/99.	22
18.	Hunt Club Building on Bert's Pasture Road.	22
19.	House, 7099 Highway 99/57.	23
20.	Braxton House, 1117 Steel Bridge Road	24
21.	Concrete Silo.	24
22.	Old Hunt Camp on Barrington	25

23. Map illustrating the locations of historic built environment resources within the

proposed expansion boundaries.

<u>List of Tables</u>

1. Above-Ground Historic Resources Identified and Documented for Evaluation for the proposed Townsend Bombing Range Expansion. 12

28

I. Description of the Undertaking:

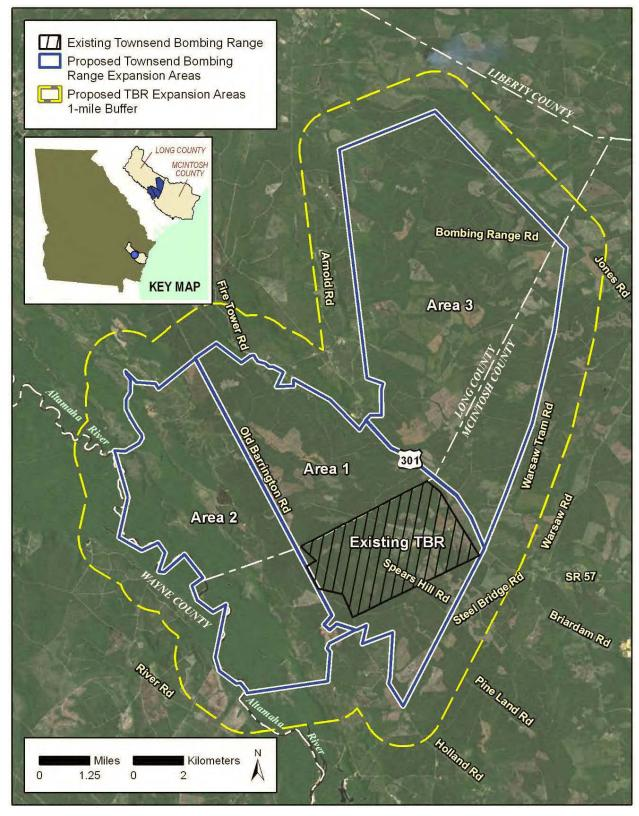
Townsend Bombing Range (TBR) was identified for expansion and modernization by the Marine Corps Requirements Oversight Council (MROC) in February 2009. The Office of the Secretary of Defense (OSD) approved an investigation of land acquisition opportunities to further the mission at TBR in December of 2009. Currently, an Environmental Impact Statement (EIS) is underway to analyze the expansion and modernization alternatives. The EIS will assess the alternatives in regard to environmental impacts including impacts to cultural resources.

In compliance with the National Historic Preservation Act of 1966 (NHPA), two cultural resources investigations were conducted, an archaeological investigation and a historic built environment survey. Southeastern Archaeological Research, Inc. (SEARCH) was contracted by Naval Facilities and Engineering Command Southeast (NAVFAC SE) to conduct an archaeological survey of select areas of the proposed expansion area. The staff architectural historian for NAVFAC SE conducted the built environment survey which is the focus of this report.

II. Area of Potential Effects

The Area of Potential Effects (APE) for the proposed TBR expansion is located in McIntosh and Long County, Georgia. These areas, comprising 51,580 acres (Figure 1), were originally considered; one of those areas (Area 2) has since been removed for consideration. The map on the following page illustrates the existing Townsend Bombing Range and the proposed expansion areas 1 and 3.

Figure 1, USGS Map with Aerial illustrating the proposed expansion areas for Townsend Bombing Range, SEARCH, Inc.




III. Methodology to Identify Historic Properties

SEARCH, Inc. conducted a record search and literature review of the proposed expansion area and a one-mile buffer in early 2011 (Figure 1). This research included reviewing historic maps, USGS maps, USDA maps, existing Georgia Survey Site Files, and local history information. The preliminary research revealed that four previously recorded resources are inside the proposed boundary expansion and thirteen are within the one-mile buffer area surrounding the expansion area. The information identified during the preliminary research phase provided the basis for preparing for the reconnaissance survey.

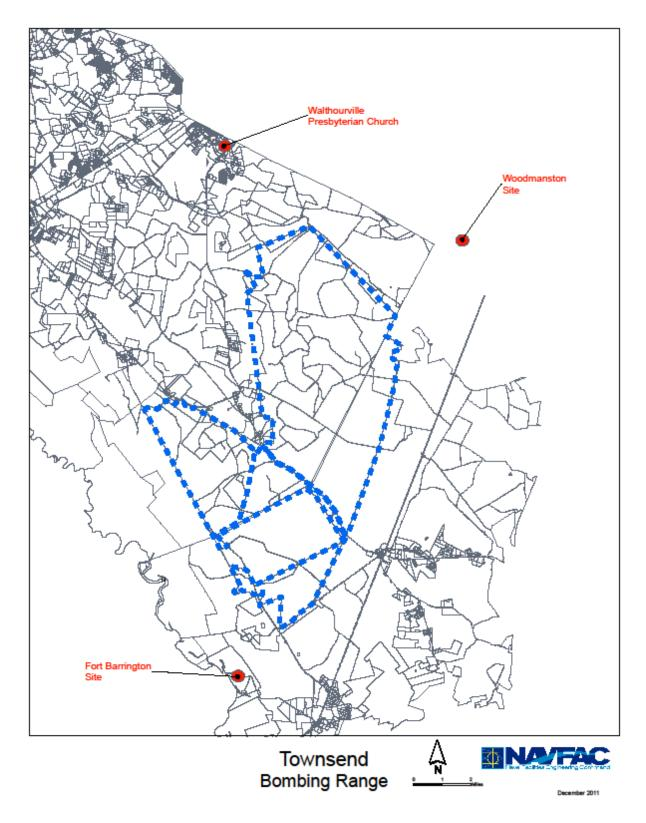
The research phase of the project also provided information on three National Register listed properties well outside the boundaries of the proposed expansion but in the general vicinity. Walthourville Presbyterian Church (Figure 2) is approximately two to three miles north of the Area 3 boundary. The second property is the Woodmanston Site (Figure 3), located east of Barrington Ferry Road in Liberty County, approximately two miles northeast of the northeast boundary of Area 3. The final National Register property is Fort Barrington site located southeast of the proposed expansion. The proposed expansion of Townsend Bombing Range will not impact any of these National Register listed historic properties (Figure 4).





Figures 2 and 3, The Walthourville Presbyterian Church (left) and the Woodmanston Plantation Site (above) are both listed in the National Register of Historic Places.

Figure 4. Map of National Register listed properties near proposed expansion area.



In preparation for the reconnaissance survey research was conducted in the Georgia Survey Site Files available online and the McIntosh and Long County public libraries. Full size 1978 USGS maps (East of Ludowici Quad, the Bugg Island Quad, and the Townsend Quad) were acquired for field maps. These maps provide location information of buildings and structures constructed prior to 1978. Review of the 1978 USGS Maps revealed that there were no recorded buildings within the APE boundaries extant in 1978 and only one recorded cemetery within the APE boundary. Georgia Department of Transportation Maps were also referenced for field assistance. NAVFAC SE sought right-of-entry for the private property within the proposed expansion area. Right-of-entry was obtained for 24,031.22 acres in Area 1 and 3 of the 36,828 acres proposed for acquisition to expand the range. No buildings or structures were observed on USGS Maps, aerial photography, or from the public right of way of the remaining 12,796.78 acres. If any of the additional 12,796.78 acres is acquired by the Department of the Navy in the future, additional cultural resources investigations will be required to ensure compliance with the NHPA. For the purposes of this report the field survey area is defined as the 24,031.22 acres where right-of-entry was granted and areas visible from the public right-of-way.

During the reconnaissance survey an effort was made to locate all seventeen of the resources identified in the preliminary archival research. All roadways within the survey area were traveled in search of above-ground historic resources. In addition, all public roads were traveled within and adjacent to the boundary expansion. The initial field investigation determined that several of the resources in the preliminary research were outside of the proposed boundaries and would not require survey at this time. These resources were mapped and noted for future reference. It is important to note that if the boundaries are changed in the future these resources may require evaluation. The results of the survey found five resources within the expansion area that warrant intensive survey.

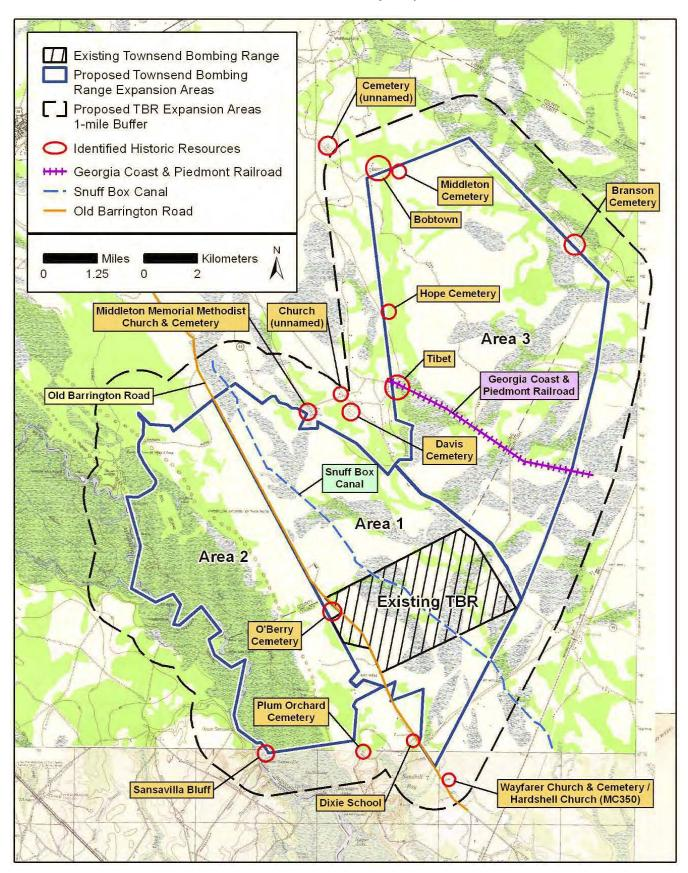
The reconnaissance survey was conducted between August and October, 2011. After the initial site visit was completed and visible properties mapped on the USGS maps the McIntosh County and Long County public records were reviewed online. These records were reviewed to assess property boundaries and secure estimated construction dates for all of the properties in the APE over fifty years old. Tax records can sometimes substantiate an estimated construction date but it is important to note that the accuracy of Tax Records vary from county to county.

An additional records search was conducted online and at public libraries for previous historic resources surveys. The records search uncovered a 1989 county-wide survey for McIntosh County and various survey records associated with historic building investigations. A search of the SHPO survey files revealed 53 built resources previously surveyed in Long County and 758 resources previously surveyed in McIntosh County. The SHPO was contacted and confirmed that the online files and 1989 survey are complete records for both counties. None of the previously recorded resources in Long County fall within the APE for the Townsend Bombing Range Expansion. There were three previously recorded resources near but outside the APE for Townsend Bombing Range Expansion; Bobtown Hunting Club, Middleton Memorial Church Cemetery, and Davis Cemetery. In McIntosh County, again none of the previously recorded resources fall within the APE, but four are near but outside the APE boundary; the Townsend Bombing Range Target, the Townsend Air Strip, a Concrete Silo, and remains of a single

dwelling (not located). All were determined "potentially eligible" for listing in the National Register of Historic Places (NRHP) in the previous survey. Potentially eligible is usually denoted when additional research and contextual information is required before a final determination can be made. In the case of all of these properties additional research is necessary to determine eligibility for listing in the NRHP. Cemeteries are not typically eligible for listing in the National Register, however, their historic significance and importance to the community is unquestioned.

Three additional trips at one-to-two days each were conducted to complete the reconnaissance survey, accurately map resources of potential eligibility, photograph resources when possible, and locate all the resources. The map below (Figure 5) illustrates the findings of the preliminary research provided by SEARCH; please note that Area 2 is no longer considered within the APE for the Townsend Bombing Range Expansion project.

Figure 5, Proposed Expansion Area for Townsend Bombing Range with Potential Cultural Resources Identified by SEARCH, INC.



IV. Survey Findings:

The reconnaissance survey resulted in the identification of five historic built resources where right-of-entry was granted within the APE. It is important to note and understand that right-of-entry was not granted for the entire APE. Therefore, the historian observed private property only from the public right of way or public road where right-of-entry was not granted; in those instances, only structures and buildings that were visible from the public right-of-way were noted. Private property may contain outbuildings, more than one primary building, and even cemeteries, however these were only noted if easily visible from the right of entry or through identification in the public records. If these properties are potentially impacted by future Federal undertakings additional research and documentation may be necessary to determine if the properties are eligible for listing in the NRHP.

The survey set out to identify and document all seventeen of the resources outlined in the preliminary research provided by SEARCH, Inc. The resources not able to be located and documented in the field included Bobtown, (no buildings are shown on the 1978 USGS maps), Tibet, and Dixie School. Middleton Cemetery in the northern portion of the APE is located on private property and could not be accessed. Sansavilla Bluff is located in Wayne County and no longer included in the APE. Unnamed Cemetery on Tidwell Ford Road is well outside the boundary; and Unnamed Church located on the northwest side of King and Arnold Roads was no longer extant on that site. These seven resources were eliminated from the survey.

During the reconnaissance survey several resources were observed that were not in the preliminary research. In all, fourteen additional resources were identified and mapped during the reconnaissance survey. Many of these resources once identified were determined to be outside the proposed expansion boundary and were therefore eliminated from the survey. Some of these are very close to the boundary and may require additional analysis if the project moves forward and the boundaries are expanded or changed.

The table below (Table 1) lists the resources (North to South) identified and documented during the reconnaissance survey and includes resources identified during the archival research and field research. The survey area for Table 1 includes the original APE including Areas 1, 2, and 3 as well as the buffer area used in the archival research; this is illustrated in Figure 6 on page 15. The location of the resources including County, Relationship to the Proposed Expansion Area and nearest road or physical address is included in the table. The source of preliminary research and whether or not the resource has been recorded with the Georgia State Survey program is also in the table. The last category, titled "evaluation required" simply means that a full evaluation and determination of eligibility will be required prior to any impact by a Federal agency. The proposed expansion project will have to be approved and a determination of the impacts prior to evaluation of the resources. The property surveyed during this phase is on private property. Figure 6 illustrates the original APE for the expansion, property, where right of entry was granted is colored yellow and gold. The numbers illustrated on the map were assigned by NAVFAC SE for identification purposes.

Table 1: Above-Ground Historic Resources Identified and Documented for Evaluation for the proposed Townsend Bombing Range Expansion.

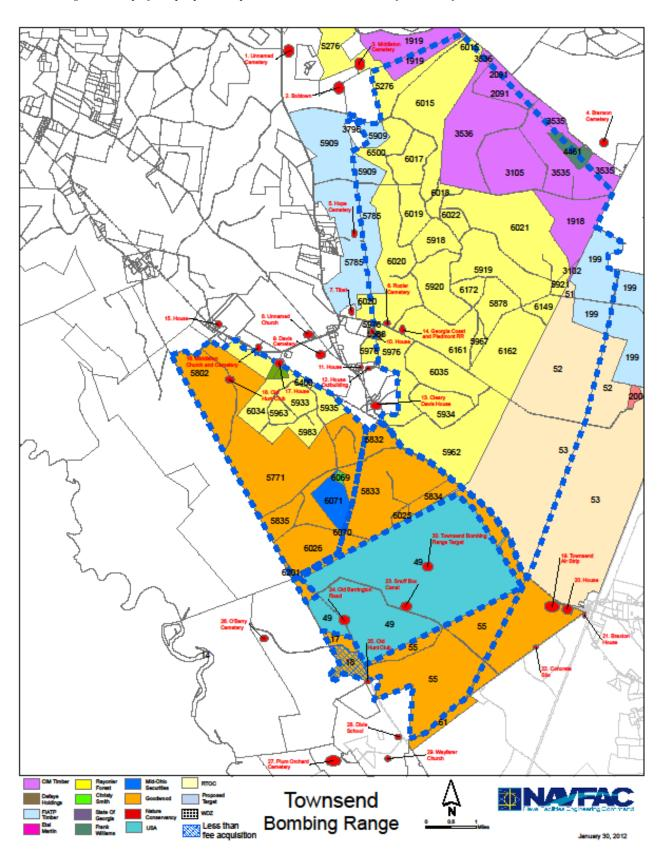
	Site Name	County	Area	Location	Source of Preliminary Information	Previously Recorded Resource?	Evaluation Required
1	Unnamed Cemetery	Long	Outside 3	Exact location unknown, approximate location outside boundary	SEARCH	No	No
2	Bobtown	Long	Outside 3	Vicinity Bobtown Road	SEARCH	No	No
3	Middleton Cemetery	Long	Outside 3	North of Bobtown Rd.	SEARCH USGS Map	No	No
4	Branson Cemetery	Long	Outside 3	End of Branson Cemetery Road	USGS Map	No	No
5	Hope Cemetery	Long	Outside 3	Hope Cemetery Road	USGS Map	No	No
6	Rozier Cemetery	Long	3	NW of Intersection of New and GC & P Roads	Property Managers Map	No	Yes
7	Tibet	Long	Outside 3	Butter Davis and Arnold Road	SEARCH	No	No
8	Unnamed Church	Long	Outside 3		SEARCH	No	No
9	Davis Cemetery	Long	Outside 3	End of Davis Cemetery Road	SEARCH, NAHGIS, USGS Map	Yes	No
10	House	Long	Outside 3	825 Butter Davis Road	Field Inspection	No	No
11	House	Long	Outside 3	Butter Davis Road	Field Inspection	No	No
12	House/Outbuilding	Long	Outside 3	Young Road	Field Inspection	No	No
13	Cleary Davis House	Long	Outside 3	King Road	Field Inspection	No	No
14	Georgia Coast and Piedmont RR	Long, McIntosh	3	Parallel to Townsend Road	SEARCH	No	Yes

	Site Name	County	Area	Location	Source of Preliminary Information	Previously Recorded Resource?	Evaluation Required
15	House	Long	Outside 1	Hwy 57/99 at intersection with Lennie Mae Road	Field Inspection	No	No
16	Middleton Church and Cemetery	Long	Outside 1	Hwy 57/99 At intersection with Tibet Road	SEARCH NAHRGIS USGS Map	Yes	No
17	House	Long	1	64 Low Country Lane	Field Inspection	No	Yes
18	Hunt Club	Long	1	Berts Pasture Road	SEARCH Field Inspection	No	No
19	Townsend Air Strip	McIntosh	Outside 1	West Side HWY 57, Townsend	NAHRGIS USGS Map	Yes	No
20	House	McIntosh	Outside 1	West Side HWY 57, Townsend	Field Inspection	No	No
21	Braxton House	McIntosh	Outside 1	1117 Steel Bridge Road	NAHRGIS	Yes	No
22	Concrete Silo	McIntosh	Outside 1	Steel Bridge Road	NAHRGIS	Yes	No
23	Snuff Box Canal	Long, McIntosh	1		SEARCH NAHRGIS	Yes	Yes
24	Old Barrington Road	Long, McIntosh	1, 2	Old Barrington Road, Blue's Reach Road	SEARCH NAHRGIS	No	Yes
25	Old Hunt Club	McIntosh	Outside 1	Old Barrington Road	Field Inspection	No	No
26	O'Berry Cemetery	McIntosh	Outside 1	O'Berry Cemetery Road	SEARCH Property Managers	No	No

					Map		
	Site Name	County	Area	Location	Source of	Previously	Evaluation
					Preliminary	Recorded	Required
					Information	Resource?	
27	Plum Orchard	McIntosh	Outside	Plum Orchard	SEARCH	No	No
	Cemetery		2	Cemetery Road			
28	Dixie School	McIntosh	Outside	West of Steel	SEARCH	No	No
			1	Bridge Road			
29	Wayfarer Church	McIntosh	Outside	Hardshell Road	SEARCH	Yes	No
			1		NAHRGIS		
30	TBR Target	McIntosh	Outside	Inside Existing	NAHRGIS	Yes	No
			1	TBR			
31	Sansavilla Bluff	Wayne	Outside	Altamaha River	SEARCH	No	No
			2				

The table above illustrates that five (5) resources found within the APE (properties visible from the public right-of-way or right-of-entry granted) will require an evaluation and determination of eligibility for listing in the NRHP, however, this is not a requirement for the completion of the EIS. These resources include Rozier Cemetery, Georgia Coast and Piedmont Railroad, House at 64 Low Country Lane, Snuff Box Canal, and the Old Barrington Road. If the additional 12,796.78 acres are acquired for the expansion project, that area will also require survey to ensure that historic built resources are considered as part of the action. Further, if the expansion area changes, is altered, or expanded, additional resources may require evaluation.

Figure 6, Map of the proposed expansion area with location information for historic built resources.



The following list of resources summarizes the finding of the reconnaissance survey.

- 1. **Unnamed Cemetery**, Long County, Outside Area 3. This cemetery is reportedly well outside the boundaries of the expansion area and was not located during the survey.
- 2. **Bobtown,** Long County, Outside Area 3, Vicinity of Bobtown Road. The preliminary research located Bobtown on the 1943 Ludowici USGS Map. The community included approximately ten structures as depicted on the map without major roads. The 1978 USGS map illustrates no structures in the Bobtown vicinity. The resource survey confirmed that no pre-1963 buildings associated with the community are extant. No evaluation is required at this time because the resource falls outside the proposed expansion boundaries.
- 3. **Middleton Cemetery,** Long County, Outside Area 3. This cemetery is illustrated on both the 1973 East of Ludowici USGS Map and the Georgia Department of Transportation Map. The cemetery appears to be at the end of a trail that leads north from Bobtown Road approximately one mile west of the intersection of Bobtown Road and Tibet Road. The trail that leads to the cemetery is on private property and could not be accessed for a site inspection. The Long County Cemetery Survey includes the Middleton Cemetery which is also known as the Bobtown Cemetery. Reportedly, there are thirteen markers, belonging to the Branson, Devries, Middleton, DeLoach, and William's families. It is outside the proposed boundary and will not require evaluation at this time.
- 4. **Branson Cemetery,** Long County, Outside Area 3. The cemetery is located at the end of Branson Cemetery Road near the intersection with Barrington Ferry Road. There is a gate posted "No Trespassing" on Branson Cemetery Road that prohibits access to the cemetery. The cemetery is outside the proposed boundary and will not require evaluation at this time.
- 5. **Hope Cemetery,** Long County, Outside Area 3. The cemetery is located at the end of Hope Cemetery Road approximately 1/2 of a mile east of Tibet Road. Online and research specifically on findagrave.com lists ten internments at Hope Cemetery, the earliest being 1915. The surnames associated with the cemetery are Hope, Davis, Collins, and Townsend. This cemetery is just outside the proposed expansion Area 3.
- 6. **Rozier Cemetery,** Long County, Inside Area 3. This cemetery was not illustrated on any of the USGS Maps, Georgia DoT Maps, or within the local cemetery surveys. It was however, labeled as "Historic Grave" on the maps provided by the property manager. The cemetery is located northwest of the intersection of GC & P Road and New Road within the Rayonier Property. The cemetery is fenced with a wood and wire fence. It is overgrown with hardwood and pine. There is one grave marker, it is a standard round-top, marble marker provided by the United Daughters of the Confederacy (UDC). It is inscribed as follows,

B.B. Rozier Co. K 5th GA CAV CSA By UDC The National Association of the Daughters of the Confederacy was organized in Nashville, Tennessee 1894. The name was changed to the United Daughters of the Confederacy in 1895. The objectives of the organization according to the website http://www.hqudc.org/ are as follows:

- To collect and preserve the material necessary for a truthful history of the War Between the States and to protect, preserve, and mark the places made historic by Confederate valor.
- To assist descendants of worthy Confederates in securing a proper education.
- To fulfill the sacred duty of benevolence toward the survivor of the War and those dependent upon them.
- To honor the memory of those who served and those who fell in the service of the Confederate States of America.
- To record the part played during the War by Southern women, including their patient endurance of hardship, their patriotic devotion during the struggle, and their untiring efforts during the post-War reconstruction of the South.
- To cherish the ties of friendship among the members of the Organization

The marker placed here for B.B. Rozier was placed in accordance with the UDC objective to "honor the memory of those who served and those who fell in the service of the Confederate States of America". It is not known if the local UDC chapter placed the marker or if the family requested the marker and placed it. The Librarian at the UDC Headquarters in Richmond, Virginia may be able to provide additional information. Several attempts to make contact were made up to publication of this report and will continue until contact is made.





Figures 7-8, Marker for B.B. Rozier (left) and view of the cemetery and fence (right)

Research found a Benjamin B. Rozier enlisted in the 5th Georgia Calvary on May 21, 1862. He was a third Corporal (Officer) in the McIntosh Light Dragoons. Preliminary research indicates that he did not die in battle but this is inconclusive pending additional research and confirmation. This is the only marker evident in the cemetery and it is located in the southwest corner of the cemetery. It is not known if there are other graves. Additional research will be required should land acquisition occur to determine how many graves, or if any graves are at this location.

7. **Tibet,** Long County, Outside Area 3. Tibet appears on the 1943 Ludowici USGS map outside the western boundary of Area 3. The community was composed of several structures and buildings and Davis Cemetery. Tibet's lifeblood was the naval store

industry that boomed with the arrival of the railroad in the 1890s. Tibet was a stop on the Georgia Coast and Piedmont Railroad and the location of a turpentine distillery in the early 1900s (Sullivan 1992). There is little remaining from Tibet except for the Davis Cemetery. Most of the buildings and structures in the vicinity do not appear to be over fifty years of age. Additional research and documentation is necessary to determine if any of the extant buildings are historically associated with Tibet or the Turpentine Industry. This area is outside the proposed expansion.

- 8. **Unnamed Church**, Long County, Outside Area 3. Preliminary research indicated that this church was located at the northwest side of the intersection of King Road and Arnold Road. There was no church found at this location and it is not evident on the 1978 East of Ludowici USGS Map. This location is outside of the proposed expansion boundary.
- 9. **Davis Cemetery,** Long County, Outside Area 3. The Davis Cemetery is located at the end of Davis Cemetery Road, west of the intersection with King Road. It is a well-maintained, fenced cemetery with approximately 144 graves. The earliest grave is that of Jordan Ernest Poppell who died in 1880. Burials are still taking place in this cemetery. Cemeteries are generally not eligible for listing in the NRHP but are irreplaceable resources to the families and communities they honor and represent. The Davis Cemetery is outside the proposed expansion boundary.

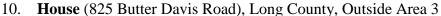




Figure 9, View of 825 Butter Davis

There is no information available for the house at 825 Butter Davis Road. It is not shown on the USGS Maps and it was not previously surveyed. The house is on private property but is visible from Butter Davis Road. The Long County Tax records list a building described as an "old house" but list the construction date as 1991. There are a couple of possibilities in this case, the date is incorrect or the house was moved to this location in 1991. From the distance the house appears to date from the 19th century. Closer inspection is needed to provide a more accurate construction date. The house at 825 Butter Davis Road is outside of the proposed expansion area.

11. **House** (Butter Davis Road), Long County, Outside Area 3.



Figure 10, House on west side of Butter Davis Road.

This house is located on the west side of Butter Davis Road just north of the intersection with Young's Road. It is set well back from the road and surrounded by a picket fence. It is located on private property but is visible from a distance from the road. The house appears to be a one-story gable-and-wing house form with a rear gable ell. The tax records state that the house was built in 1978 though it appears approximately 20 years earlier than the tax date. Additional research will be necessary to determine the construction date and the history. This property is outside the proposed expansion area.

12. **Poppell House and Outbuilding** (Young's Road), Long County, Outside Area 3.



Figure 11, View of the Poppell House with mobile home and outbuilding.

The house and outbuilding on Young's Road are located on private property but were observed from Young's Road. Both buildings are visible on the 1978 Townsend USGS Map. The earliest deed on the tax records is 1921 transferring the property from E.V. Baggs to Mary E. Poppell. Both buildings appear to be late nineteenth or early twentieth century buildings. Physically inspecting the property is necessary to narrow down the estimated construction date. The tax records list it as "Old House" with a default date of 1991. There is also a mobile home on the site which is mid-late twentieth century and not eligible for listing in the NRHP because it is a common form and type without individual significance. The house is a single-story, side-gable frame house with no windows on the front elevation. Three plank doors are evident and the end of the porch has been enclosed.

The outbuilding is behind the mobile home and not visible except that it is frame with metal gable roof. This property is outside the proposed expansion area.

13. Cleary Davis House (King Road), Long County, Outside Area 3.



Figure 12, Photo of the Cleary Davis House in the distance.

The Cleary Davis House is barely visible from the road. A long tree surrounded drive leads to the house. From the road the house appears to be over fifty years old. The tax records substantiate that age by recording the house was built around 1900. The tax records also list six outbuildings associated with the property dating from the late twentieth century. The property is outside the proposed expansion area.

14. **Georgia Coast and Piedmont Railroad**, Long and McIntosh County, Area 3.

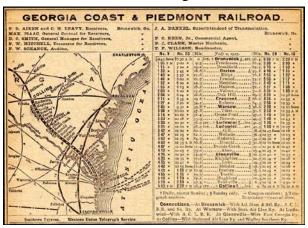


Figure 13, This map from <u>Official Guide of the Railways</u>, April 1918, shows Tibet as a stop on the GC & P Railroad.

The Georgia Coast and Piedmont Railroad was built to transport timber from the inland area to the coast. The GC & P as it was known was built between 1894 and 1904 from Collins to Darien. The rail was abandoned around 1918. The tracks have been removed and all that remains is the rail bed. The rail bed is a structure but without the tracks or support structures and buildings to provide the context for the rail line it does not appear to meet the criteria for significance as required by the NRHP, however a full evaluation and determination of eligibility will be required if the proposed expansion is approved.

15. **Lennie Mae Middleton House** (8501 Hwy 57 across from Lennie Mae Road), Long County, Outside Area 1.



Figure 14, The Lennie Mae Middleton

This house is an excellent example of a small vernacular side-gable form. It is a one-story, three-bay, side-gable frame house with an attached full-width shed porch and metal roof. Additional research and documentation is required to determine if this house meets the criteria for listing in the NRHP. The property is outside the proposed expansion area.

16. **Middleton Church and Cemetery**, Long County, Outside Area 1.





Figure 15-16, Middleton Memorial Methodist Church and Cemetery

The Middleton Memorial Church and cemetery are located on the west side of Highway 57/99 at the intersection with Tibet Road. A cornerstone on the building provides that the Middleton Memorial Methodist Church was established at this location in 1925 and the current church building is a result of a 1966 remodeling. As such the building is not quite fifty years old and does not meet the minimum criteria for NRHP listing. Recommend reevaluating the church in 2016 when the church turns fifty years of age. The adjacent cemetery pre-dates the church and the establishment date. There are approximately 229 graves in the Middleton Memorial Cemetery the earliest recorded is the grave of William M. Middleton, Sr. who died in 1871. The church and cemetery are outside the proposed expansion area.

17. **House** (64 Low Country Lane), Long County, Area 1. House, 67 Low Country Lane, South Side of HWY 57/99.



Figure 17, House at 64 Low Country Lane on the south side of Hwy 57/99.

This house is on private property and not accessible. The description was gathered from information visible from the street and from the public property records. The house is a two-story, three-bay, side-gable frame Colonial Revival-style house with two-story attached porch. The porch is supported on the first floor by brick piers and square columns, the square columns continue up through the second floor. A plain balustrade adorns the second floor porch. Both façade stories have a central door flanked by one bay of windows on either side. The first floor has a half-glazed replacement door flanked by paired six-over-six double-hung windows with shutters. The second floor façade has a full-glazed multi-light door flanked by single, six-over-six double-hung windows. The roof is pierced by a central brick chimney. A frame open shed addition has been added to the south end. There are other buildings on the property but they are not visible from the public right-of-way. The property is inside the proposed expansion area. This property will require evaluation for listing in the NRHP if the land is acquired.

18. **Hunt Club** (Bert's Pasture Road), Long County, Area 1.



Figure 18, Hunt Club Building on Bert's Pasture Road.

This Hunt Club Building, located within Area 1 of the proposed expansion, is a simple gable-front, one-room building. It appears to be constructed from salvaged materials and is utilitarian in nature. The building appears to date from the 1970s. It is associated with the hunting activities in Long County and southeast Georgia. However, it does not appear to meet the general age criteria for listing in the NRHP nor does it appear to meet the criteria

for Criteria Consideration G, a property that has achieved significance within the last fifty years. Therefore, this building is not considered a historic property as defined by the NHPA. Recommend evaluation once the fifty year age is met if the property is acquired by a federal agency.

- 19. Townsend Air Strip, McIntosh County, Outside Area 1. Townsend Landing Strip (former) Army Base, located on the south side of HWY 57 just west of the intersection with Steel Bridge Road. This property was not accessible, a "No Trespassing" sign and Closed Gate prohibited entry. The property was surveyed in 1989 by William Chapman. That report stated the Army Air Strip was built in 1941 to facilitate training during World War II. It continued to be used for reserve training until 1989. The airstrip, a Quonset hut, and a gable-front house that was used for an office is all that remains from the Army Air Strip days. This property is outside the proposed expansion area.
- 20. House (Hwy 99/57, Townsend), McIntosh County, Outside Area 1.



Figure 19, House, 7099 Highway 99/57.

The house at 7099 Highway 99/57 just west of Townsend is private property and only visible from the public right-of-way. It is a one-story, three-bay, gable-front, frame house that appears to date from the 1940s. The gable-front porch is enclosed with screen and there are single and paired windows. The house has recently received a new metal roof not illustrated here. The McIntosh County Tax Records list it as constructed in 1954 but it appears older than 1954. The gable-front house is a common house form in Georgia and throughout the southeastern United States therefore, it does not appear that this house would be eligible for listing in the NRHP. This house is outside the proposed expansion area.

21. Braxton House, 1117 Steel Bridge Road, McIntosh County, Outside Area 1.



Figure 20, Braxton House, 1117 Steel Bridge Road.

This house is located at 1117 in the curve of Steel Bridge Road. Constructed around 1920 this is a two-story, gable-and-wing house with a screened porch. It was surveyed in 1989 and was recommended potentially eligible based on its rare gable-and-wing house type within the county. Additional research into the gable-and-wing context in McIntosh County as well as the history of the house is required to determine if the house meets the criteria for listing in the NRHP. The house is outside and across the street from the proposed expansion area.

22. Concrete Silo, McIntosh County, Area 1. Concrete Silo. The concrete silo is sited on the



north side of Cox Road, south of the existing Townsend Bombing Range site. It is a single structure constructed of poured concrete reinforced with steel re-barr. It is fourteen sections high with each section being three feet high. It is likely a remnant of a dairy farm in the area dating from the 1930s and 1940s. The Silo stands just outside of the proposed expansion area.

Figure 21. Concrete Silo.

23. Snuff Box Canal, Long and McIntosh County, Area 1. The Snuff Box Canal is a seventeen-mile-long ditch constructed by the Union Camp Corporation in the 1960s to drain the area and facilitate timber growth and harvesting. The canal was recorded in 1989 by Chapman and Associates as "a striking landscape feature". However, it was incorrectly recorded as constructed in the 1940s. Buddy Sullivan references the Snuff Box Canal in his publication, "Early Days in the Georgia Tidewater: The Story of McIntosh County and Sapelo Island", and states that the canal represented the first water control project of this magnitude completed in forestry and was the most ambitious single undertaking completed by the Union Camp Corporation. This was undoubtedly a major accomplishment for Union Camp but using canals for forest drainage was not an uncommon practice in the coastal areas of the southeast United States. "Drainage to lower the water table or remove standing water is used in timber management, especially to establish pine on the southeastern coast plain. Drainage

involves ditching, or widening, or straightening, and deepening of existing stream channels." (Wenger, p. 671). The Snuff Box Canal is located in a particularly swampy area of McIntosh County. It was essential to the production of the pine plantation to drain the area and maintain it for growth and harvesting. Although the Snuff Box Canal is a striking landscape feature and a major project for the Union Camp Corporation it does not appear to be a significant historic structure as defined by the NRHP. Part of this structure runs through the expansion area, a determination of eligibility will be required should any future Federal project have the potential to impact this resource.

- 24. **Old Barrington Road**, Long and McIntosh County, Area 1. Old Barrington Road (DT) runs north/south through the Area 1 expansion area. Also known as Blues Reach Road, this road has historically served the area and continues to do so today. Known locally as an old Indian trail that ran through Long and McIntosh Counties. The road paralleled the Altamaha River and navigated the swamps to provide access from Darien northward to the Barrington Ferry on the river, south of Fort Barrington (Sullivan, 1992). The road serves as the southern boundary of Area 1. A determination of eligibility will be required should any future Federal project have the potential to impact this resource.
- 25. Old Hunt Club (Barrington Road), Long County, Outside Area 1. Old Hunt Club Building.
 - This small building is located outside Area 1 and was posted with "No Trespassing" signs. The building appears to be similar to many hunt club buildings, constructed from salvaged materials and unpainted. Additional research will be required to determine first, the age of the building, and second its relevance within the regions hunt club context. The building is close but outside the boundary of Area 1.



Figure 22, Old Hunt Camp on Barrington Road.

- 26. **O'Berry Cemetery**, McIntosh County, Outside Area 1. This cemetery is not illustrated on any of the historic maps. Preliminary Research found it reported in the Cemeteries of McIntosh County, Georgia (Gladstone 2000), which states that there is as sign on an oak tree that reads "Old Cemetery". The only location information was that it is adjacent to the paper company gate on Miller Lake Road. Figure 3 in this report illustrates O'Berry Cemetery near the southwestern boundary of the present range. This information is incorrect. The cemetery was correctly mapped on a timber map provided by the property manager. This map provided enough information to locate and document the cemetery. It is accurately mapped on Figure 6. The cemetery is located on the east side of O'Berry Cemetery Road north of the intersection with Rozier Town Road. The cemetery is fenced but there are no markers, the only identification is a sign on a tree stating "O'Berry Cemetery". Reportedly, there are thirteen markers, belonging to the O'Berry Family. This cemetery is outside the proposed expansion area.
- 27. **Plum Orchard Cemetery**, McIntosh County, Outside Area 1. The Plum Orchard Cemetery is located at the end of Plum Orchard Cemetery Road. It is a well-maintained cemetery and contains a variety of markers including wooden, marble, and concrete. The oldest marker

- dates to the 1890s. Prevalent names include O'Berry, Rozier, and Ryals. This cemetery is outside the proposed expansion area.
- 28. **Dixie School**, McIntosh County, Outside Area 1. Preliminary Research found the Dixie School on the 1929 McIntosh County Soil Survey. It was placed on the west side of the intersection of Steel Bridge Road and Blues Reach Road. This resource was not found. The condition of the area during the survey was very overgrown for surface inspection. The location of the Dixie School is outside the proposed boundary for the expansion.
- 29. **Wayfarer Church**, McIntosh County, Outside Area 1 Wayfarer Church and Cemetery. This property is well outside the boundary but worthy of mention. This church is located southwest of the Area 1 boundary and appears to meet the requirements for listing in the NRHP.
- 30. **Townsend Bombing Range Target**, McIntosh County, Inside Area 1. The target is identified on the 1978 USGS Map for Townsend. It was also surveyed as part of the 1989 county-wide survey conducted by William Chapman and Associates. That survey recommended that the target is likely not eligible for listing. The target described in the survey dates from World War II. During World War II, Townsend Bombing Range encompassed tens of thousands of acres. The range has significantly decreased since that time and the training and targets have changed to meet the mission. Due to the changes in the environment and the range it is likely that there is not sufficient integrity for the target to meet the requirements of the NRHP. The target is part of the existing range, not the expansion area; therefore it is not part of this project or the Environmental Impact Statement.
- 31. **Sansavilla Bluff**, Wayne County, Outside Area 2. Resource is located in Area 2 along the Altamaha River, which is no longer under consideration for this project; therefore, this resource was not located or evaluated.

V. Conclusion and Recommendations

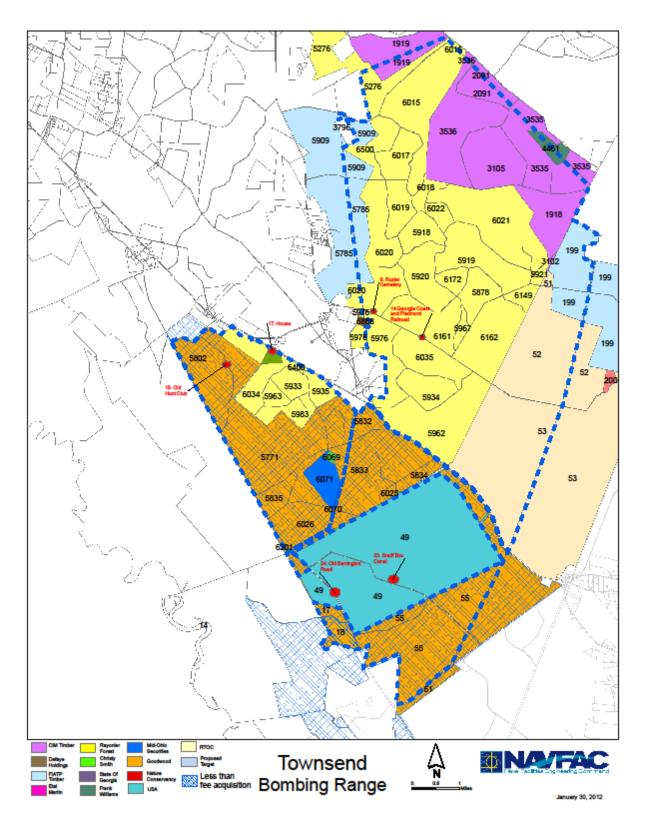
After completing the reconnaissance survey and researching historic architecture in McIntosh County and Long County, Georgia, six resources were identified inside the proposed expansion area, where right-of-entry was granted or properties were visible from the public right-of-way. Five of these will warrant evaluation should the property be acquired. The map (Figure 23) on the following page illustrates the location of each of the six properties listed below and their location within the proposed expansion area.

These properties are listed below with recommendations.

- 1. Rozier Cemetery (6), Long County, Area 3, Rayonier Property, Requires Further Evaluation.
- 2. Georgia Railroad (14), Area 3, Private Property, Does not appear to meet the National Register Criteria for eligibility. An evaluation is required to support the preliminary assessment.
- 3. House (17) (64 Low Country Lane), Long County, Area 1, Private Property. Requires further evaluation to determine eligibility under Criteria A, B, and C.
- 4. Hunt Club (18), Bert's Pasture Road, Long County, Area 1, Goodwood Property. Does not appear to meet the National Register criteria for eligibility. No further work until building reaches fifty years of age.
- 5. Snuff Box Canal (23), Area 1, McIntosh and Long County, Goodwood Property, USA Property, and Private Property. Does not appear to meet the National Register Criteria for eligibility. An evaluation is required to support the preliminary assessment.
- 6. Old Barrington Road (24), Area 1 and 2, McIntosh and Long County, Goodwood Property and Private Property. Has the potential to meet the criteria for listing in the NRHP. Requires further evaluation to determine eligibility under Criteria A.

These properties represent those identified within those portions of the APE for which right of entry was granted or that could be viewed from public right-of-ways. Further, property within the proposed expansion where right of entry was not obtained will also require survey for historic properties if obtained in the future. It is also important to note that that, per 36 CFR 800.5 (2) Examples of Adverse Effects, effects can also be atmospheric, therefore, the introduction of visual, atmospheric, or audible elements that diminish the integrity of the properties significant historic features can result in an adverse effect. Therefore, potentially eligible properties outside the boundaries of the proposed expansion may require evaluation and a determination of effect if the undertaking will exceed the current boundaries either physically, visually, or audibly.

Figure 23, Map illustrating the locations of historic built resources within and around the proposed expansion boundaries.



VI. Professional Qualifications

Michelle A. Michael, Architectural Historian with NAVFAC SE meets the professional qualifications for Architectural History. Ms. Michael has a Masters in Historic Preservation from the University of Georgia and seventeen years experience in the field of historic preservation and architectural history.

VII. Bibliographical References

Chapman & Associates, 1989 House Survey, McIntosh County.

County Public Records, Office of the Tax Assessor, McIntosh County, Georgia.

Department of the Interior, National Park Service, <u>the Secretary of Interior's Standards for</u> Identification and Evaluation.

Department of the Interior, National Park Service. National Register Bulletin: <u>How to Complete</u> the National Register Form.

Georgia Department of Natural Resources, Historic Preservation Division, Georgia's Natural Archaeological and Historic Resources Geographic Information System, Long County and McIntosh County Records.

Long County Public Records, Office of the Tax Assessor, Long County, Georgia.

Long County Public Records, Office of the Register of Deeds, Long County, Georgia.

Lower Altamaha Historical Society, <u>Cemeteries of McIntosh County</u>, Brunswick, GA: Reagan Printing Company, Inc. 2000

Shirk, Elizabeth, Environmental Review Coordinator, Historic Preservation Division, Georgia Department of Natural Resources, email correspondence, February 14, 2012.

Sullivan, Buddy, <u>Early Days on the Georgia Tidewater</u>: <u>The Story of McIntosh County and</u> Sapelo Island, McIntosh County Board of Commissioners, 1992.

NAHRGIS Page 1 of 3

Georgia Historic Resources Historic Preservation Division, Georgia Department of Natural Resources.

220209

Resource ID

Long				
LG-01 Middleton Memorial Methodist Church Cemetery				
Highway 57 at Tibet Road				
Site				
Funerary-Cemetery				
Funerary-Cemetery				
c1885				
Additions: Description Date Description Date				
Moved: Description Date				
Destroyed: Description: Date:				
Unknown				
Unknown				
No academic style				
Not applicable				
Not applicable				

https://www.itos.uga.edu/nahrgisjsp/historic/queryResource.jsp?resource_id=220209

11/13/2011

NAHRGIS Page 2 of 3

	Lateral exterior [Brick]				
Item 20. Type Of Construction	Balloon frame/platform frame				
Item 21. Exterior material(s)	Wood-Weatherboard/clapboard/beveled siding				
Item 22. Foundation material(s)	Brick				
Item 23. Porches	Wrap-around [Front] [1 story] [Full] [Wood] [Shed/pent]				
Item 24. Windows	Double-hung sash [Flat-headed] [3/1] [Rectangular]				
Item 25. Additional physical description	Exposed rafter tails. Craftsman style doors with lights. Side shed addition. Potentially 4 units. Circular wooden porch piers.				
	LG-03-01 front.ioa (100k)				
Item 26. Pictures	LG-03-02 left.ing (113k)				
	LG-03-03 right.ipg (107k)				
Item 27. Description of outbuildings (if any)					
Item 29. Description of Landscape Features	Yard setting-Informal/picturesque				
	Number of Buildings: 1				
	Number of Structures: 0				
Item 30. Count	Number of Outbuildings: 0				
	Number of Sites: 0				
	Number of Landscape features: 0				
Item 31. Description of the environment	Rural-Non-agricultural [Mixed old and new]				
Item 32. Archeological Potential					
Item 33. History					
Item 34. Historical theme(s)	Architecture				
Item 34. Distinctive aspects of GA's history					
Item 35. Significance					
Item 36. Sources of Information					
Item 37. Prepared By	AEB FindIt University of Georgia Athens GA 30802				
Item 38. Date Of Survey	Survey Resurvey 2009				

Item 39. Government preservation

https://www.itos.uga.edu/nahrgisjsp/historic/queryResource_jsp?resource_id=220229

11/13/2011

NAHRGIS Page 3 of 3

Item 39. Government	
preservation activity	

preservation douvity						
Item 40. National Register Eligibility	Appears to meet Nat. Reg. criteria					
Item 41. USGS quadrangle name	Bug Island					
	Zone	Easting	Northing			
Item 41. UTM Reference and	17	439731	3497950			
XY Coordinates	X Coordinate	Y Coordinate				
	-81.63542	31.61679				
Item 42. Tax map number	Item 42. Tax map number					
Item 43. Recognition and Date	Recognition Date					
Item 43. State Agency	n 43. State Agency					
Item 43. Condition	Condition Due To Threatened By					

TIP: To print this report select Print from the browser 'File' menu.
 These results are based on survey data in the database at the time of the search. Not all areas of the state have been surveyed, and not all surveyed areas have been surveyed to current standards. Unsurveyed resources meeting the parameters of your search/query may exist in surveyed and unsurveyed areas.
 This is a product of Georgia's Natural, Archaeological, and Historic Resources GIS developed by The Carl Vinson Institute of Government, ITOS Division at The University of Georgia. The University of Georgia expressly disclaims responsibility for damages or liability that may arise from the use of this report.

NAHRGIS Page 1 of 3

Georgia Historic Resources Historic Preservation Division, Georgia Department of Natural Resources.

Resource ID	220234				
County	Long				
Item 1. Resource Name	LG-06 Davis Cemetery				
Item 3. Resource Address/Location	Davis Cemetery Road				
Item 4. Owner's Name and Address					
Item 5. Classification	Site				
Item 7. Current Use	Funerary-Cemetery				
Item 7. Original Use	Funerary-Cemetery				
Item 8. Date of Construction (or estimate)	c1863				
	Altered: Description Date				
Item 9. Major Changes	Additions: Description Date				
item 3. major Changes	Moved: Description Date				
	Destroyed: Description: Date:				
Item 10. Architect/engineer/designer	Unknown				
ltem 11. Contractor/builder/craftsman	Unknown				
Item 12. Style	No academic style				
Item 13. Building Type	Not applicable				
Item 14. Original Floor Plan					
Item 15. Plan Shape					
Item 16. Number Of Stories					
Item 17. Facade Symmetry					
Item 17. Front Door(s)	Not applicable				
Item 18. Roof Type					
Item 18. Roof Material					
Item 19. Chimney placement and Material					
Item 20. Type Of Construction					
Item 21. Exterior material(s)					
Item 22. Foundation material(s)					

https://www.itos.uga.edu/nahrgisjsp/historic/queryResource.jsp?resource_id=220234

11/13/2011

NAHRGIS Page 2 of 3

Item 23. Porches	
Item 24. Windows	
Item 25. Additional physical description	Approximately 75-100 graves. Has wooden markers. Oldest observed grave dating to 1863. Common names include: Davis, Poppell, Rozier. Contains hand-etched graves. Contains graves of WWII veterans.
	LG-08-01.ipg (108k)
Item 26. Pictures	LG-08-02.jpg (109k)
	LG-08-03.ipg (112k)
	LG-08-04.ipg (128k)
Item 27. Description of outbuildings (if any)	
Item 29. Description of Landscape Features	Rural landscape/agricultural fields-Cemetery
	Number of Buildings: 0
	Number of Structures: 0
Item 30. Count	Number of Outbuildings: 0
	Number of Sites: 1
	Number of Landscape features: 0
Item 31. Description of the environment	Rural-Forested/wooded [Mixed old and new]
Item 32. Archeological Potential	
Item 33. History	
	Religion
Item 34. Historical theme(s)	Social/cultural development
Item 34. Distinctive aspects of GA's history	
Item 35. Significance	
Item 36. Sources of Information	
	AEB
	FindIt University of Georgia
Item 37. Prepared By	
	Athens GA 30802
	Survey Resurvey
Item 38. Date Of Survey	2009
Item 39. Government preservation activity	
Item 40. National Register Eligibility	May meet National Register criteria
Item 41. USGS quadrangle name	Townsend

https://www.itos.uga.edu/nahrgisjsp/historic/queryResource_jsp?resource_id=220234

11/13/2011

	Zone	Easting	Northing
Item 41. UTM Reference and XY	17	441695	3497814
Coordinates	X Coordinate	Y Coordinate	
	-81.61471	31.61566	
Item 42. Tax map number			
Item 43. Recognition and Date	Recognition	Date	
Item 43. State Agency			
Item 43. Condition	Condition Du	e To Threater	ned By

TIP: To print this report select Print from the browser 'File' menu.
 These results are based on survey data in the database at the time of the search. Not all areas of the state have been surveyed, and not all surveyed areas have been surveyed to current standards. Unsurveyed resources meeting the parameters of your search/query may exist in surveyed and unsurveyed areas.
 This is a product of Georgia's Natural, Archaeological, and Historic Resources GIS developed by The Carl Vinson Institute of Government, ITOS Division at The University of Georgia. The University of Georgia expressly disclaims responsibility for damages or liability that may arise from the use of this report.

Georgia Historic Resources Historic Preservation Division, Georgia Department of Natural Resources.

Resource ID	46877			
County	McIntosh			
Item 1. Resource Name	Townsend Army Base Target			
Item 3. Resource Address/Location	S side Warsaw Tram Road, West of Townsend Air Strip Townsend			
Item 4. Owner's Name and Address				
Item 5. Classification	Site			
Item 7. Current Use	Vacant/not in use			
Item 7. Original Use				
Item 8. Date of Construction (or estimate)	c1941			
Item 9. Major Changes	Altered: Description Date Additions: Description Date Moved: Description Date			
	Destroyed: Description: Date:			
Item 10. Architect/engineer/designer				
ltem 11. Contractor/builder/craftsman				
Item 12. Style				
Item 13. Building Type				
Item 14. Original Floor Plan				
Item 15. Plan Shape				
Item 16. Number Of Stories				
Item 17. Facade Symmetry				
Item 17. Front Door(s)				
Item 18. Roof Type				
Item 18. Roof Material				
Item 19. Chimney placement and Material				
Item 20. Type Of Construction				
Item 21. Exterior material(s)				
Item 22. Foundation material(s)				
Item 23. Porches				

 $https://www.itos.uga.edu/nahrgisjsp/historic/queryResource.jsp?resource_id=46877$

Item 24. Windows			
Item 25. Additional physical description	1960s, when the b		mbardment for training from the 1940s to
Item 26. Pictures	GHR Scanned Fo	rm.PDF (202k)	
Item 27. Description of outbuildings (if any)			
Item 29. Description of Landscape Features			
	Number of Build	ings: 0	
	Number of Struc	tures: 0	
Item 30. Count	Number of Outb	uildings: 0	
	Number of Sites:	<u> </u>	
	Number of Land	scape features: 0	
Item 31. Description of the environment	Rural-Non-agricul	tural [Mixed old and	new]
Item 32. Archeological Potential			
Item 33. History	for aerial bombard		now abandoned. Elevated mound used m the 1940s to the 1960s, when the base the had, was closed.
Item 34. Historical theme(s)	Military		
Item 34. Distinctive aspects of GA's history			
	History-Activity [G	iood example/illustra	ation]
Item 35. Significance	an unusual landso McIntosh Co. onc		nnant of an air base, once of a number
Item 36. Sources of Information			
Item 37. Prepared By	WRC Chapman & Assoc 667 Cobb Street Athens, GA 30606		
Item 38. Date Of Survey	Survey Resurve	<u>y</u>	
Item 39. Government preservation activity			
ltem 40. National Register Eligibility	Appears not to me	eet Nat. Reg. criteria	a significance
ltem 41. USGS quadrangle name	Townsend		
	Zone	Easting	Northing
Item 41. UTM Reference and XY	17	445100	3491920
Item 41. UTM Reference and XY Coordinates	17 X Coordinate	Y Coordinate	3491920

https://www.itos.uga.edu/nahrgisjsp/historic/queryResource.jsp?resource_id=46877

Item 42. Tax map number	
Item 43. Recognition and Date	Recognition Date
Item 43. State Agency	
Item 43. Condition	Condition Due To Threatened By

- TIP: To print this report select Print from the browser 'File' menu.
 These results are based on survey data in the database at the time of the search. Not all areas of the state have been surveyed, and not all surveyed areas have been surveyed to current standards. Unsurveyed resources meeting the parameters of your search/query may exist in surveyed and unsurveyed areas.
 This is a product of Georgia's Natural, Archaeological, and Historic Resources GIS developed by The Carl Vinson Institute of Government, ITOS Division at The University of Georgia. The University of Georgia expressly disclaims responsibility for damages or liability that may arise from the use of this report.

Georgia Historic Resources Historic Preservation Division, Georgia Department of Natural Resources.

Resource ID	46855					
County	McIntosh	McIntosh				
Item 1. Resource Name	Townsend Ai	ir Strip / Army Base				
Item 3. Resource Address/Location	S side of Rt. Townsend	side of Rt. 99, .5 mi. W of intersection with RR line. ownsend				
Item 4. Owner's Name and Address	Georgia Fore County Office	tate of Georgia eorgia Forestry Commission ounty Office ownsend, GA				
Item 5. Classification	Building					
Item 7. Current Use	Government	tal/public-Government office-County				
Item 7. Original Use	Military-Milit	ary facility-Army				
Item 8. Date of Construction (or estimate)	c1941					
	Altered:	Description numerous alterations suggested, but no specifics given	Date			
Item 9. Major Changes	Additions:	Description Date				
	Moved:	Description Date				
	Destroyed:	Description: Date:				
Item 10. Architect/engineer/designer						
ltem 11. Contractor/builder/craftsman						
Item 12. Style	No academi	c style				
Item 13. Building Type						
Item 14. Original Floor Plan						
Item 15. Plan Shape	Rectangular					
Item 16. Number Of Stories	One					
Item 17. Facade Symmetry						
Item 17. Front Door(s)						
Item 18. Roof Type						
Item 18. Roof Material	Metal-Corru	gated sheet				
Item 19. Chimney placement and Material	No chimney	observed				
Item 20. Type Of Construction	Metal/steel f	raming				

https://www.itos.uga.edu/nahrgisjsp/historic/queryResource.jsp?resource_id=46855

Item 21. Exterior material(s)	Metal-Sheet metal/corrugated met	al			
Item 22. Foundation material(s)	Concrete				
Item 23. Porches					
Item 24. Windows					
Item 25. Additional physical description	Look-out tower and one quonset hu site are generally maintained.	ut (corrugated metal) are left. The airstrip and			
Item 26. Pictures	GHR Scanned Form.PDF (304k)				
Item 27. Description of outbuildings (if any)	Garage [large garage located on s	ite for modern bulldozers]			
Item 29. Description of Landscape Features	Yard setting-Casual/unplanned pavement				
	Number of Buildings:	2			
	Number of Structures:	0			
Item 30. Count	Number of Outbuildings:	1			
	Number of Sites:	0			
	Number of Landscape features:	0			
Item 31. Description of the	Rural-Non-agricultural [Mixed old a	and new]			
environment	near woods				
Item 32. Archeological Potential					
Item 33. History	reserve training until recently. The	g base during WWII. The base was used for air strip, look-out tower, quonset hut, and that was once a much larger institution. A t.			
Item 34. Historical theme(s)	Military				
Item 34. Distinctive aspects of GA's history					
Item 35. Significance	History-Activity [Good example/illu	stration]			
item 55. Significance	site is recognizable as a WW II tra	ining base			
Item 36. Sources of Information					
Item 37. Prepared By	MEA Chapman & Associates 687 Cobb Street Athens, GA 30606				
Item 38. Date Of Survey	Survey Resurvey 1989				
Item 39. Government preservation activity					

Item 40. National Register

https://www.itos.uga.edu/nahrgisjsp/historic/queryResource.jsp?resource_id=46855

Eligibility	More information	needed			
Item 41. USGS quadrangle name	Townsend				
	Zone	Easting	Northing		
Item 41. UTM Reference and	17	449560	3489520		
XY Coordinates	X Coordinate	Y Coordinate			
	-81.53136536271	31.5412052824			
Item 42. Tax map number					
Item 43. Recognition and Date	Recognition Dat	e			
Item 43. State Agency					
Item 43. Condition	Condition Due T	o Threatened B	y		

TIP: To print this report select Print from the browser 'File' menu.
 These results are based on survey data in the database at the time of the search. Not all areas of the state have been surveyed, and not all surveyed areas have been surveyed to current standards. Unsurveyed resources meeting the parameters of your search/query may exist in surveyed and unsurveyed areas.
 This is a product of Georgia's Natural, Archaeological, and Historic Resources GIS developed by The Carl Vinson Institute of Government, ITOS Division at The University of Georgia. The University of Georgia expressly disclaims responsibility for damages or liability that may arise from the use of this report.

Georgia Historic Resources Historic Preservation Division, Georgia Department of Natural Resources.

Resource ID	46840	
County	McIntosh	
Item 1. Resource Name	concrete silo	
Item 3. Resource Address/Location	W side of Rt. Townsend Townsend	251 between Cox and Townsend, approx. 2 mi. SW of
Item 4. Owner's Name and Address		
Item 5. Classification	Structure	
Item 7. Current Use	Vacant/not in	n use
Item 7. Original Use	Agriculture/f	ood processing-Agricultural outbuildings-Silo
Item 8. Date of Construction (or estimate)	c1930 — 195	0
	Altered:	Description Date
	Additions:	Description Date
Item 9. Major Changes	Moved:	Description Date
	Destroyed:	Description: Date:
Item 10. Architect/engineer/designer		
ltem 11. Contractor/builder/craftsman		
Item 12. Style		
Item 13. Building Type		
Item 14. Original Floor Plan		
Item 15. Plan Shape	Circular	
Item 16. Number Of Stories		
Item 17. Facade Symmetry		
Item 17. Front Door(s)		
Item 18. Roof Type		
Item 18. Roof Material		
Item 19. Chimney placement and Material	No chimney	observed
Item 20. Type Of Construction	Poured cond	crete (bearing wall)
Item 21. Exterior material(s)	Concrete-Po	oured wall

 $https://www.itos.uga.edu/nahrgisjsp/historic/queryResource_jsp?resource_id=46840$

Item 22. Foundation material(s)	Concrete			
Item 23. Porches				
Item 24. Windows				
Item 25. Additional physical description	cold poured concret approx. 18 ft.	e; consists of 14	sections 3 ft. high each - diameter	
Item 26. Pictures	GHR Scanned For	m.PDF (243k)		
Item 27. Description of outbuildings (if any)				
Item 29. Description of	Forest/woods-Natu	ral		
Landscape Features	overgrown property			
	Number of Buildin	ngs:	0	
	Number of Struct	ures:	<u>1</u>	
Item 30. Count	Number of Outbu	ildings:	0	
	Number of Sites:		0	
	Number of Lands	cape features:	0	
Item 31. Description of the environment	Rural-Non-agricult	ural [Old resourc	es]	
Item 32. Archeological Potential				
Item 33. History			ents of 1930s-40s and the building of the lived dairy farming in area.	
W 24 IE-4-3-14(-)	Architecture			
Item 34. Historical theme(s)	Agriculture			
Item 34. Distinctive aspects of GA's history				
Item 35. Significance	History-Activity			
item 55. Significance	remnant of short-lived dairy industry in county			
Item 36. Sources of Information	William Haynes (Lo	ocal historian) - H	History Description	
Item 37. Prepared By	MEA Chapman & Associa 667 Cobb Street Athens, GA 30606	ates		
Item 38. Date Of Survey	Survey Resurvey			
Item 39. Government preservation activity				
Item 40. National Register Eligibility	More information n	eeded		
Item 41. USGS quadrangle name	Townsend			
	Zone	Easting	Northing	

https://www.itos.uga.edu/nahrgisjsp/historic/queryResource.jsp?resource_id=46840

	17	447420	3487600
Item 41. UTM Reference and XY Coordinates	X Coordinate	Y Coordinate	_
	-81.553806290103	31.523786701498	
Item 42. Tax map number			
Item 43. Recognition and Date	Recognition Date		
Item 43. State Agency			
Item 43. Condition	Condition Due To	Threatened By	

TIP: To print this report select Print from the browser 'File' menu.
 These results are based on survey data in the database at the time of the search. Not all areas of the state have been surveyed, and not all surveyed areas have been surveyed to current standards. Unsurveyed resources meeting the parameters of your search/query may exist in surveyed and unsurveyed areas.
 This is a product of Georgia's Natural, Archaeological, and Historic Resources GIS developed by The Carl Vinson Institute of Government, ITOS Division at The University of Georgia. The University of Georgia expressly disclaims responsibility for damages or liability that may arise from the use of this report.

Georgia Historic Resources Historic Preservation Division, Georgia Department of Natural Resources.

Resource ID	46832				
County	McIntosh	McIntosh			
Item 1. Resource Name	Snuff Box Drai	Snuff Box Drainage Canal Site			
Item 3. Resource Address/Location	At intersection Townsend	At intersection of Heron Rd. and Snuff Box Canal Townsend			
Item 4. Owner's Name and Address					
Item 5. Classification	Structure				
Item 7. Current Use	Agriculture/foo	od processing-Irrigation	facility		
Item 7. Original Use	Agriculture/foo	od processing-Irrigation	facility		
Item 8. Date of Construction (or estimate)	1940				
	Altered: I	Description Date			
Item 9. Major Changes	Additions: I	Description Date			
	Moved:	Description Date			
	Destroyed: I	Description: Date:			
ltem 10. Architect/engineer/designer					
ltem 11. Contractor/builder/craftsman					
Item 12. Style					
Item 13. Building Type					
Item 14. Original Floor Plan					
Item 15. Plan Shape					
Item 16. Number Of Stories					
Item 17. Facade Symmetry					
Item 17. Front Door(s)					
Item 18. Roof Type					
Item 18. Roof Material					
Item 19. Chimney placement and Material					
Item 20. Type Of Construction					
Item 21. Exterior material(s)					
Item 22. Foundation material(s)					

https://www.itos.uga.edu/nahrgisjsp/historic/queryResource.jsp?resource_id=46832

Item 23. Porches					
Item 24. Windows					
Item 25. Additional physical description	cement bridge over	canal present			
Item 26. Pictures	GHR Scanned Form	n.PDF (250k)			
Item 27. Description of outbuildings (if any)					
	Forest/woods-Natu	ral			
Item 29. Description of Landscape Features	Rural landscape/agricultural fields-Drainage/irrigation				
Lanuscape i catures	Snuff Box Swamp of	on NE side of c	canal woods on either side of canal		
	Number of Buildin	gs:	0		
	Number of Structu	ires:	1		
Item 30. Count	Number of Outbui	ldings:	0		
	Number of Sites:		0		
	Number of Landso	ape features:	: 0		
Item 31. Description of the environment	Rural-Non-agricultu	ral [Mixed old a	and new]		
Item 32. Archeological Potential					
Item 33. History	agricultural lands. It	was actually a	ge canal built to improve productivity of late development, dating to the late 1940 se as a landscape feature.)'s.	
	Commerce				
Item 34. Historical theme(s)	Agriculture				
Item 34. Distinctive aspects of GA's history					
Item 35. Significance	extraordinary lands	cape feature			
Item 36. Sources of Information	William Haynes (Lo	cal historian) -	- History Description		
Item 37. Prepared By	MEA Chapman & Associa 667 Cobb Street Athens, GA 30606	ites			
Item 38. Date Of Survey	Survey Resurvey				
Item 39. Government preservation activity					
Item 40. National Register Eligibility	May meet National	Register criteri	ia		
Item 41. USGS quadrangle name	Cox				
	Zone	Easting	Northing		

Item 41. UTM Reference and XY Coordinates	17	452000	3480360
	X Coordinate	Y Coordinate	
	-81.505217224116	31.458663659809	
Item 42. Tax map number			
Item 43. Recognition and Date	Recognition Date	-	
Item 43. State Agency			
Item 43. Condition	Condition Due To	Threatened By	

TIP: To print this report select Print from the browser 'File' menu.
 These results are based on survey data in the database at the time of the search. Not all areas of the state have been surveyed, and not all surveyed areas have been surveyed to current standards. Unsurveyed resources meeting the parameters of your search/query may exist in surveyed and unsurveyed areas.
 This is a product of Georgia's Natural, Archaeological, and Historic Resources GIS developed by The Carl Vinson Institute of Government, ITOS Division at The University of Georgia. The University of Georgia expressly disclaims responsibility for damages or liability that may arise from the use of this report.

